
# The October 2, 1915 Pleasant Valley Earthquake – Nevada's Largest Historical Earthquake



#### Craig M. dePolo

Nevada Bureau of Mines and Geology



### **Importance of the 1915 Earthquake**

- Largest Earthquake in Nevada
- Remarkable Foreshock Sequence
- Affected a large area of Nevada
- Advanced Geological Science
- Launched Seismology in Nevada

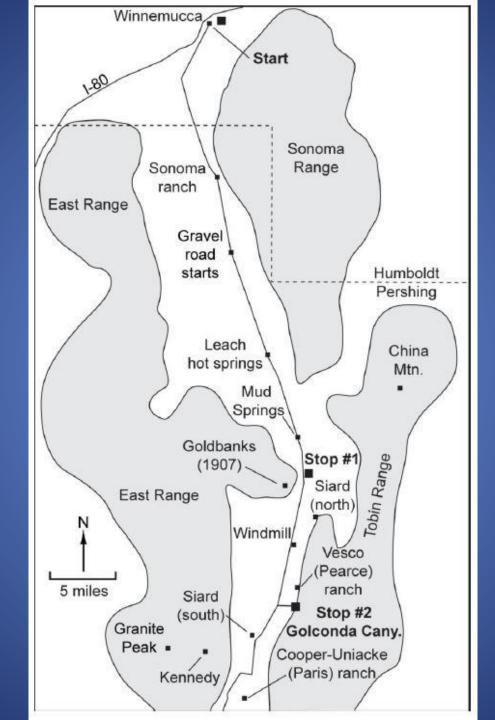
### **Importance of the 1915 Earthquake**

- Largest Earthquake in Nevada
- Remarkable Foreshock Sequence
- Affected a large area of Nevada
- Advanced Geological Science
- Launched Seismology in Nevada

Professor J. Claude Jones (1915)

## **Location Map**





## **First Rumblings**

Folgate (1987) NCNHS Accounts of Mabel Pearce McCoy

### 1:00 p.m.

"At about 1 p.m., October 2, those on the [Pearce] ranch heard a heavy rumble. We didn't really notice any shaking, but we were up and moving around at the time."

## **The Foreshock Sequence**

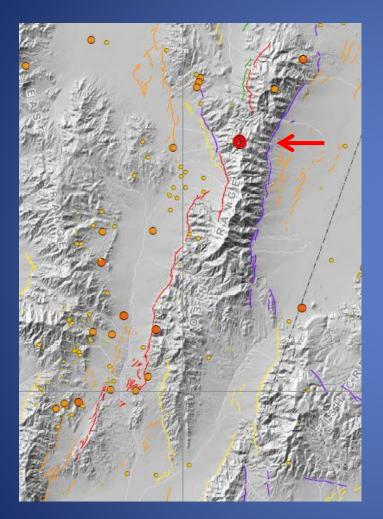
**3:40 p.m. M5.0** "with a terrific report, similar to a large dynamite blast, the mountain side of Kennedy gave a lurch due north and then vibrated for five seconds"

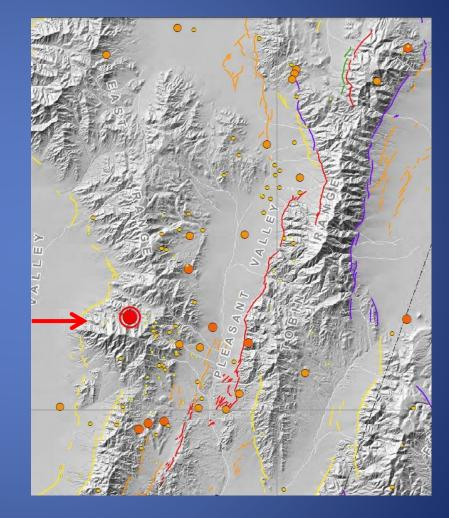
**5:49 p.m. M6.1** "without the slightest warning a great roar was heard and the earth's surface began to roll and sway up and down, evidently in all directions. ... This convulsion continued without stop for fully one and a half minutes."

"from this disturbance on, it was an incessant, continued disturbance, the earth never appeared quiet."

From Leon St. D. Roylance (1915)

### **Traditional and Proposed Epicenters**





#### Traditional Epicenter 40.5°; -117.5°

Proposed Epicenter 40.3°; -117.8°

### **Pearce Ranch**

#### 3:40 p.m. M5.0

"there was another rumble "which made us kind of nervous." We also noticed animals were nervous; the horses were moving around."

#### 5:49 p.m. M6.1

"Mabel, Lester and Mrs. Pearce were feeding the chickens out by the ranch's huge rock barn when they felt a heavy earthquake."

Water splashed out of both sides of the horse trough; trees swayed as if there was a heavy wind, but it was calm.

Folgate (1987)

## **Pearce Ranch**

"Mrs. Pearce told her daughter. Annie, to get the horses out of the barn. I am not sure why she said that, but the barn was kind of rattling."

"They [the horses] didn't want to go out of the barn, but they didn't want to stay either."

Folgate (1987)

# **The Main Shock**

#### 10:53 p.m. M7.3, Kennedy

"things had quieted, or perhaps we were unconscious in sleep, when without the slightest warning a great roar or rumbling was heard and we were thrown violently out of bed and buffeted in all directions continuously for not less than 15 minutes."

#### Leon St. D. Roylance (1915)





#### From the Stanley McCoy Collection

#### 10:53 p.m. M7.3

"This disturbance was, to my mind, the most serious and violent that a human being can experience and live through."

### Leon St. D. Roylance (1915), Kennedy

## Kennedy

### 10:53 p.m. M7.3

The mill superintendent, Mr. S.L. Berry, made a flying leap through a window, clearing the sill, rather than negotiating two sets of doors to get out of his cabin.

### Leon St. D. Roylance (1915)

### **Pearce Barn**



From the Stanley McCoy Collection

## **Schell Ranch**

"there was one man in the ranch house. The earthquake raised the ground up under the house, tipping it out of the ground. The man was so frightened he ran three miles barefoot down to the Lower Siard Ranch."

**Folgate (1987)** 

### **Small Ranch House on Schell Ranch**



#### From the Stanley McCoy Collection

# Siard Ranch – Poultry House



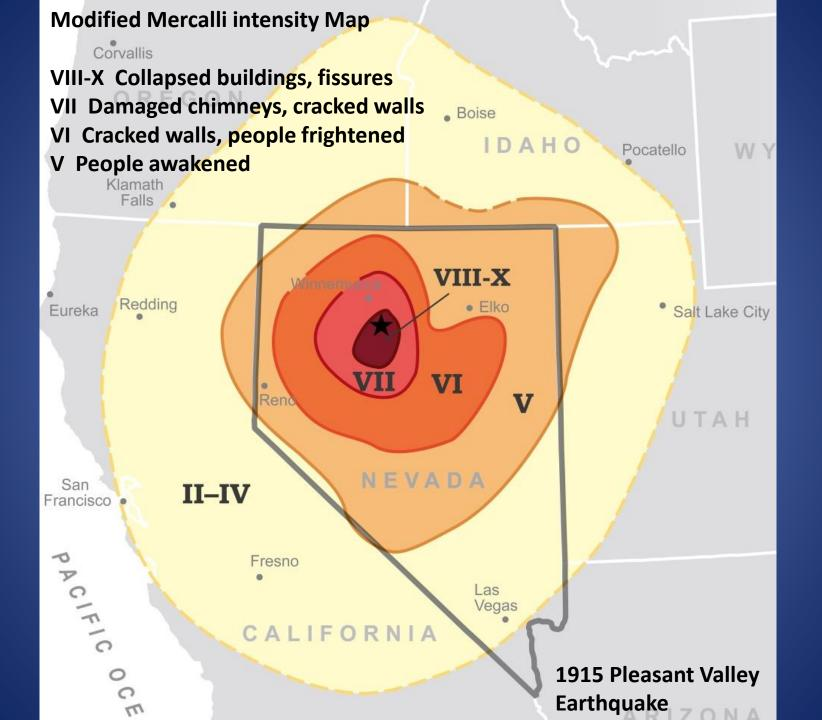
View south – men stand where walls were

#### Photo by Professor H.P. Boardman


## **Siard Ranch House**



#### From Toddy Folgate(1987), Photo courtesy of Mabel Pearce McCoy



#### University of Nevada seismoscope record



## Saturday Night Earthquake

Dances all across northern Nevada were rudely disrupted and dance halls emptied.



2008 Wells, Nevada Earthquake Damage – Front Street

## Winnemucca (Folgate, 1987)

Half the brick chimneys had damage

Winneva Hall – fire walls thrown down, cracks in front

Winnemucca Hotel – lost gable ends of adobe addition

Humboldt County Court House – downed chimneys

Winnemucca Grammer School – cracked ceilings and heating plant damage – one week out of school

### Winnemucca

Diehl Lodging House – part of brick wall thrown out


Overland Hotel (under construction) – lost part of fire wall

E. Reinhart Company – two plate glass windows demolished

**Folgate (1987)** 

# Western Pacific Railroad Depot


Toddy Folgate (1987)



## **Location Map**



## Lovelock



## **Spectacular Surface Faulting**

As the fault moved during the earthquake it reached the surface and created a fault scarp.

The surface rupture of the 1915 earthquake was 35-37 miles long and had a maximum offset of 19 feet.

## **Earthquake Faults**

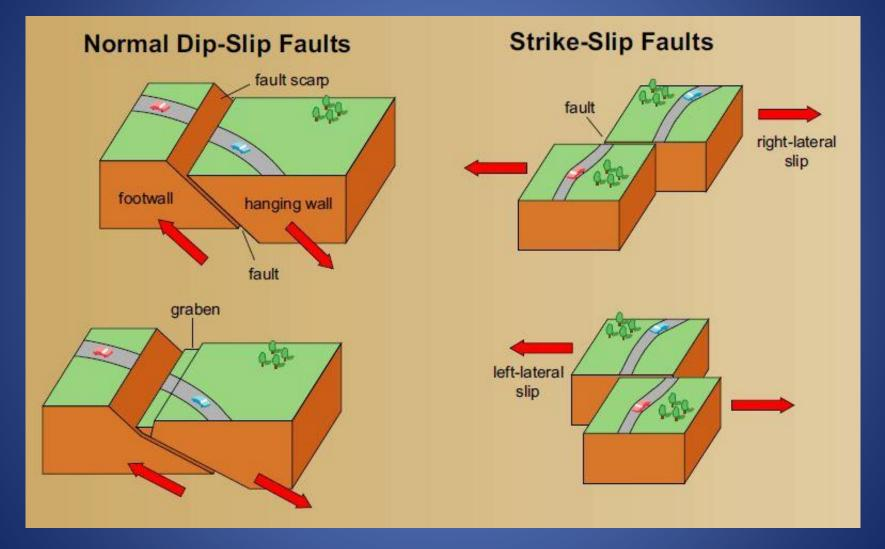




Photo by Professor D. B. Slemmons

# **1915 Surface Ruptures**




#### From the Stanley McCoy Collection

## **Pearce Ranch Scarp**



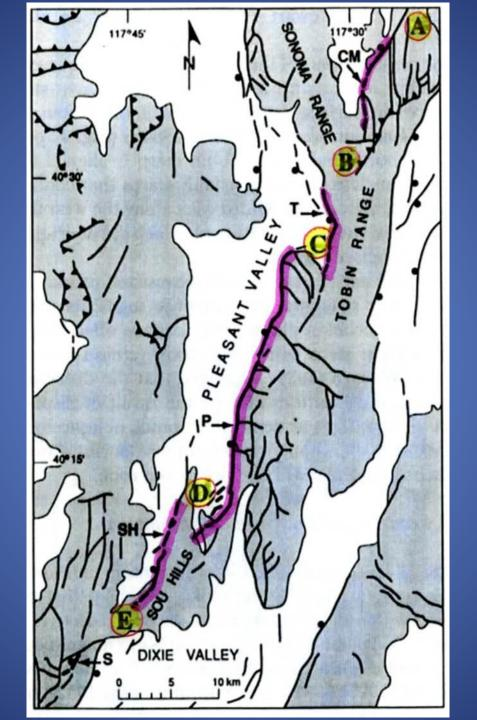
#### **Professor J. Claude Jones (1915)**




# Pearce Ranch Surface Rupture

**Mabel and Lester Pearce** 

#### From the Stanley McCoy Collection




dePolo and others (1991)



# Folks at the 1915 Ground Offset

Golconda Canyon

### **Pre-1915 Earthquake Scarp Discovered**



Siard Canyon

Dr. Robert E. Wallace (1984)

### Liquefaction

Water-saturated ground liquefies, or temporarily behaves like a liquid, and can flow sideways or vent spouts of water and sand.


### Liquefaction

Pearces at Mud Springs –

"at each great lurch of the ground the water of the spring spurted up in the air"

Leon St. D. Roylance (1915)

## Liquefaction



**Pleasant Valley** 


From the Stanley McCoy Collection



# Liquefaction near Lovelock



# THE HUMBOLDT HISTORIAN



#### EARTHQUAKE, 1915

by Toddy Folgate

More Information And Stories

SUMMER-FALL 1987

### **1915 Auto Tour**



Toddy Folgate (1987)

### 2015 Auto Tour



### **More 1915 Information**


Nevada Bureau of Mines and Geology

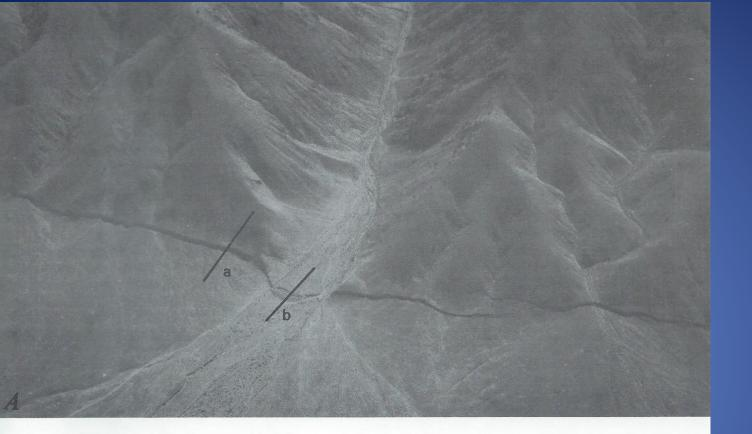
1915 Earthquake Centennial Web Page:

http://www.nbmg.unr.edu/Geohazards/ Earthquakes/1915centennial.html

NBMG Education Series E-58 – Field Guide to Earthquake Rupture

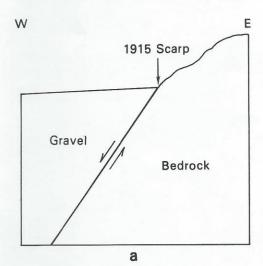
### Living with Earthquakes in Nevada

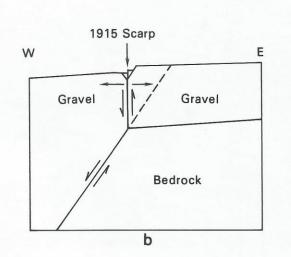




#### Fault Scarp Nature

**Miller Creek** 






Dr. Robert E. Wallace (1984)

B



Golconda Canyon fault scarp

Alan. R. Wallace (2015)

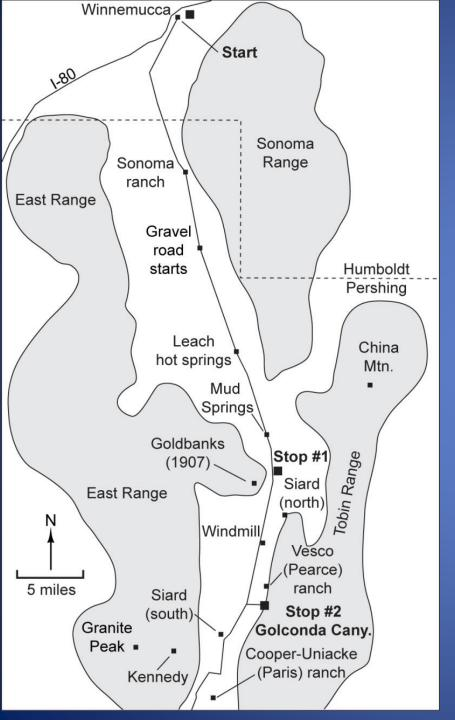


### **Pearce Ranch**

#### 10:53 p.m. M7.3

"The quake awakened Mrs. Pearce who reached out to hold onto a bedroom dresser, only to find it rolling away from her. She got up and gathered the children in the dining room. "I remember her putting pillows out there. I think she wanted to get out of the bedroom and wanted us with her."

Folgate (1987)



### Today's Auto Tour

### Thank You!


Alan R. Wallace Dana Toth Jim Faulds

### William and Louis Pearce – Mud Springs

The Pearces were hauling freight to Kennedy when about at 4 p.m. they decided to stop at Mud Springs because "he found the ground in such turmoil he was afraid to proceed farther owing to the rumbling around and the convulsive motion of the ground."

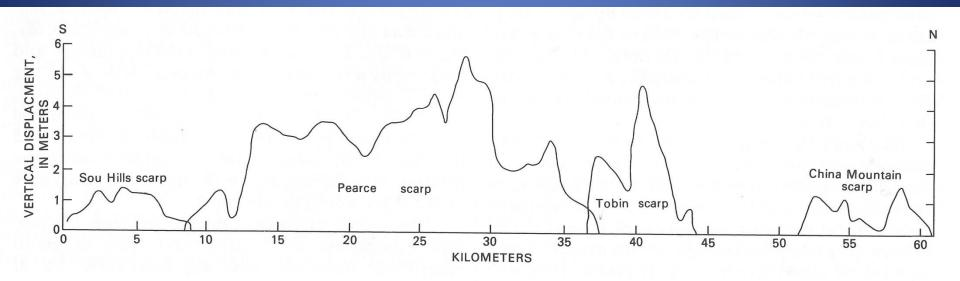
From Leon St. D. Roylance (1915)

### 1915 Surface Rupture



# **Ground Offset along the Rupture**

1 meter = 3 feet (3.28 ft)



Maximum offset about 19 feet

Dr. Robert E. Wallace (1984)



Alan R. Wallace (2015)